

# Broadband Map v5 Community and Provider Challenge Form

The Office of the Chief Information Officer ("OCIO" or "Office") recently published the Statewide Broadband Availability Map version 5 ("Map v5"). Map v5 is designed to facilitate decisions concerning future spending under federally-funded broadband programs. Because Map v5 does not use the tiered structure envisioned by Iowa Code chapter 8B and because future federally-funded grant opportunities made available by the Office in accordance with Map v5 will not conform to Iowa Code chapter 8B, the map challenge process envisioned under Iowa Code section 8B.10 does not apply. However, the Office is making available a challenge process to allow public input into whether the map accurately reflects broadband coverage as of the publication date of Map v5 (the "As Of" date of Map v5).

The Office utilizes maps and data sources made available by the Federal Communications Commission (FCC) and/or developed or produced by contractors or third parties retained or utilized by the Office. These maps and corresponding data sources represent the status of Broadband in lowa on the As Of date as reported by Communication Service Providers in Iowa. Unlike prior broadband coverage maps, Map v5 identifies broadband coverage by individual locations, making Map v5 far more granular than prior maps that displayed eligibility at the census block level.

Challenges to Map v5 will be based on presence or reliability of service and/or speed. Challengers will be required to provide for every location challenged an address and corresponding IA Location ID, to the extent a Location ID is available on the map. Challenges without this information may not be evaluated.

Every location on Map v5 reflects a status of 'likely eligible' or 'likely ineligible.' This status is based solely on speed and technology type. The eligibility of any particular location is contingent on the requirements associated with the federal funding being used to fund future Notices of Funding Availability ("NOFAs"). Eligibility determinations are subject to change over time. In addition, eligibility designations in no way guarantee facilitation of service in the future through state- or federally-funded broadband builds.

On August 2, 2022, the Office posted the final version of Broadband Availability Map v5 and opened a 30-calendar-day challenge window wherein anyone aggrieved or adversely affected by mapping determinations may challenge the Office's final determination of whether service at a particular location is accurately reflected.

This for is for PROVIDERS and COMMUNITIES only. Resident challengers should fill out the form via the Map on the website.

You must check next to each row that you have read and understood the terms of the challenge process. Without this acknowledgment, the appeal will not be evaluated.

Use the tab titled "Challenge Form" to challenge any particular location. If you would like to report an address not presenting on the map, please use the tab titled "Location Not Present on Map." You can also use this tab to report when the location is not presenting at the correct area.

### Challenger acknowledges the following (click checkbox to acknowledge):

The information on the Map may be challenged for conditions existing as of August 2, 2022 (the "As Of" date). Challenges based on changes occurring to broadband service after the As Of date will not be considered.	JG	
When submitting a challenge, evidence must be submitted for every location challenged in support of changing the likely eligible or likely ineligible status. Documentation that is speculative, generalized, or vague will not be sufficient. You may use the Sworn Statement/Survey template provided. Supporting documentation must be provided in one pdf. Reference to the page number of the supporting evidence within the pdf must be noted in Challenge Form. Challenged locations without a referenced page will not be evaluated.	JG	
The Office reserves the right to reject challenges for a variety of reasons, including but not limited to:  >> Challenges claiming buildout at a future date;  >> Challenges received reflecting incomplete information, including lacking IA Location ID;  >> Challenges to a provider's service that are submitted without supporting evidence;  >> Multiple challenge forms submitted by a provider or a community;  >> Challenges received after September 1, 2022;  >> Challenges received without all checkboxes marked indicating acknowledgement of the terms.	JG	
The Office will notify affected parties by posting to the website any notice of challenge received. Final agency decisions shall become final unless within 30 days of the posting of a final decision, a challenger or person or party aggrieved or adversely affected requests a contested case proceeding pursuant to lowa Administrative Code chapter 129-6.	JG	



## **Broadband Map V5 Provider/Community Challenge Form**

<u> </u>								
A. CHALLENGER INFORMATION								
Entity/Community Name Scenic Hills Subdivision								
FRN (Provider Only)								
Address	19910 333rd Ave							
City	Dyersville							
State	Iowa							
Zip	52040							
	B. DESIGNATED CONTACT INFORMATION							
Contact Name	Jeff Geistkemper							
Contact Phone Number	53-543-1743							
Contact Email jgeistkemper@MVEC.com								
	C EVELANATION							

#### C. EXPLANATION

To the extent you believe additional explanation is required to ensure that you are communicating full and accurate information, please provide narrative to further explain your challenge.

I wish to challenge Windstream's map indicating the speeds they can provide, I was able to use the Windstream website to demonstrate that although they claim in the mapping with the FCC & OCIO that they in fact do not offer those speeds to the residents of the subdivision (only offer 3Mb) there are 8 other homes not included in this challenge where they claim to offer over 200Mb/50Mb however no residents actually take their service so we (I) have no proof to challenge those areas

#### **D. ATTESTATION**

By signing and submitting this form, the authorized representative attests that to the best of the authorized representatives knowledge and belief, the information submitted through this challenge form is true and accurate, and the form is signed under the pains and penalties of perjury. By typing your name, you are affixing your signature to this form and attesting to the accuracy of the information submitted herein.

Authorized Signature:	Jeff Geistkemper
Title:	Resident of Subdivision (Fiber Plant Manager for Maquoketa Valley Electric Cooperative)
Date:	9/2/2022

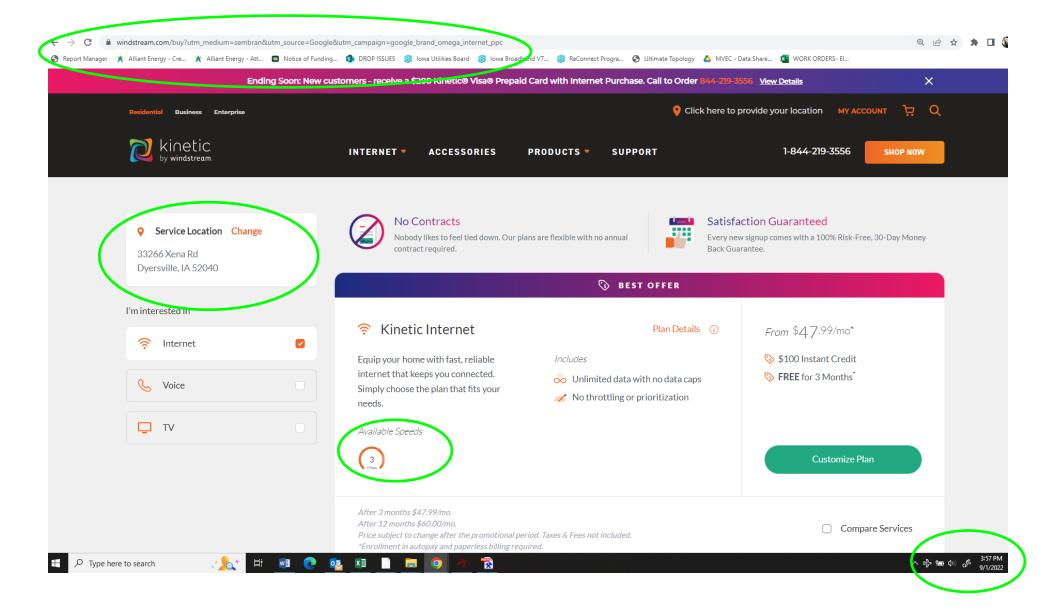
IA Location ID	Street Address	City	State	ZIP Code	No. of Units at address (house, multi-	Basis for Challenge	Challenge Detail	Fastest download speed in Mbps for this type of	Fastest upload speed in Mbps for this type of	Technology Type	Service Conditions The Map Sho	uld Reflect	Upload all suppor the page number(	Evide ting information fo s) in the cell below proof in	nce: r this location in a identifying the exa the PDF.	single PDF. Enter
				Code	residential units)			service (Enter 0-2000)	for this type of service (Enter 0-2000)	Туре	Is this location served, underserved, or unserved?	Technology Type	Sworn Statement/ Survey Response	Broadband study expressly citing location	Speed test at this location	Other
1096507	33266 XENA ROAD	DYERSVILLE	IA	52040	1	6-Reported speed not available for purchase (speed not offered)	Provider or Community: I am challenging a broadband provider				Underserved (25/3 < available service < 100/20)	Wired & Wireless				Page 1 & 9
1140508 1299807	33224 XENA ROAD 19962 333RD AVENUE	DYERSVILLE DYERSVILLE	IA.	52040	1	6-Reported speed not available for purchase (speed not offered) 6-Reported speed not available for purchase (speed not offered)	Provider or Community: I am challenging a broadband provider Provider or Community: I am challenging a broadband provider				Underserved (25/3 < available service < 100/20) Underserved (25/3 < available service < 100/20)	Wired & Wireless Wired & Wireless				Page 2 & 9 Page 3 & 9
20881 51353	3354 197TH STREET	DYERSVILLE	IA	52040	1	6-Reported speed not available for purchase (speed not offered)	Provider or Community: I am challenging a broadband provider				Underserved (25/3 < available service < 100/20)	Wireless				Page 4 & 9
	19720 333RD AVENUE	DYERSVILLE	IA	52040	1	6-Reported speed not available for purchase (speed not offered)	Provider or Community: I am challenging a broadband provider					Wired & Wireless				Page 5 & 9
376202 413608	19710 333RD AVENUE 19910 333RD AVENUE	DYERSVILLE DYERSVILLE	IA.	52040	1	6-Reported speed not available for purchase (speed not offered) 6-Reported speed not available for purchase (speed not offered)	Provider or Community: I am challenging a broadband provider Provider or Community: I am challenging a broadband provider				Underserved (25/3 < available service < 100/20) Underserved (25/3 < available service < 100/20)	Wired & Wireless Wired & Wireless				Page 6 & 9 Page 7 & 9
903634	19830 333RD AVENUE	DYERSVILLE	IA	52040	1	6-Reported speed not available for purchase (speed not offered)	Provider or Community: I am challenging a broadband provider				Underserved (25/3 < available service < 100/20)	Wired & Wireless				Page 8 & 9
																$\vdash$
			-													
			-													$\vdash$
																$\leftarrow$
																-
																$\Box$
		-	$\vdash$					+								$\vdash$
								$\perp$								
			$\vdash$					+								$\vdash$
			$\dashv$	-7				_								$\vdash$
								+								$\vdash$
																$\vdash$
																$\overline{}$
																-
			-													
								-					-			$\vdash$
								1								
																=
			-					+								$\vdash$
																$\leftarrow$
																$\vdash$
																==
								+								$\vdash$
			$\vdash$	$\dashv$				+								$\vdash$
																$\Box$
<u> </u>			$\vdash$					+	-				1			$\vdash$
			$\Box$	=												$\vdash$
			$\vdash$	$\dashv$				+								$\vdash$
																=
								+								$\vdash$
			$\Box$													$\vdash$
			$\vdash$					+								$\vdash$
			$\vdash$	$\dashv$				-					-			$\vdash$
			$\vdash$	-				+								$\vdash$
			$\Box$													$\vdash =$
			$\vdash$					+								$\vdash$
		-	$\vdash$					+	-				-			$\vdash$
								1								
			$\vdash$	-+				+								$\vdash$
			$\Box$													$\Box$
	1						1	1				l				

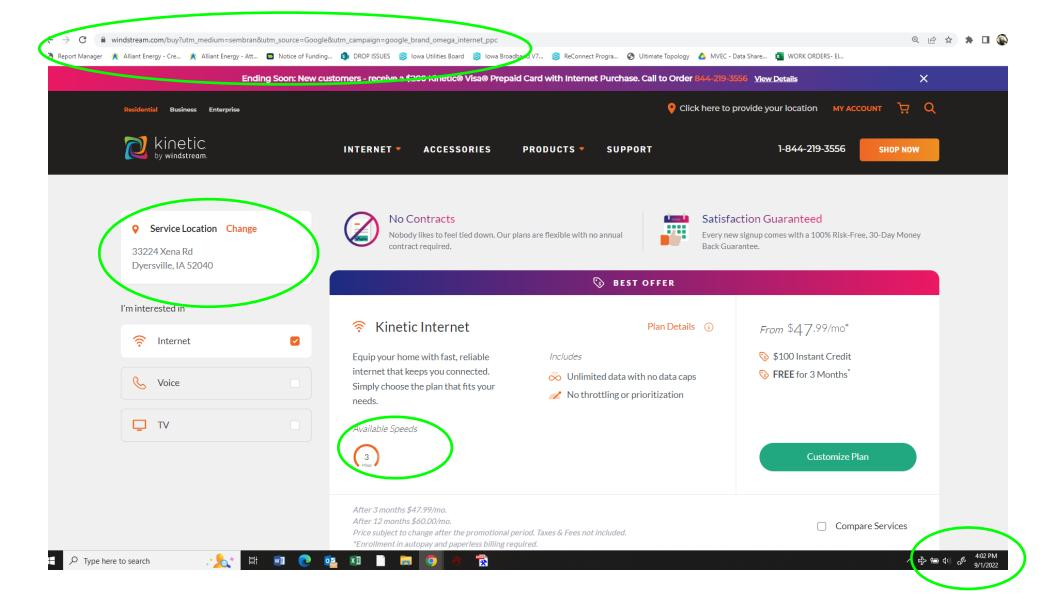
#### Location Challenge Form: Only Use This Form To Indicate that a Location is Not Present or Improperly Located on the Map

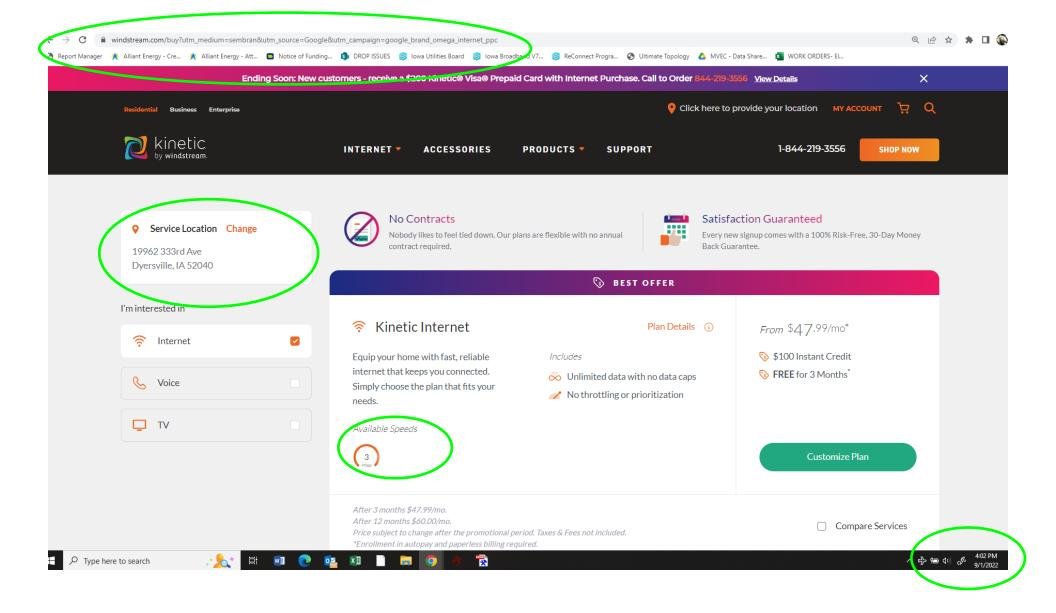
Upload all supporting information for this location in a single PDF.

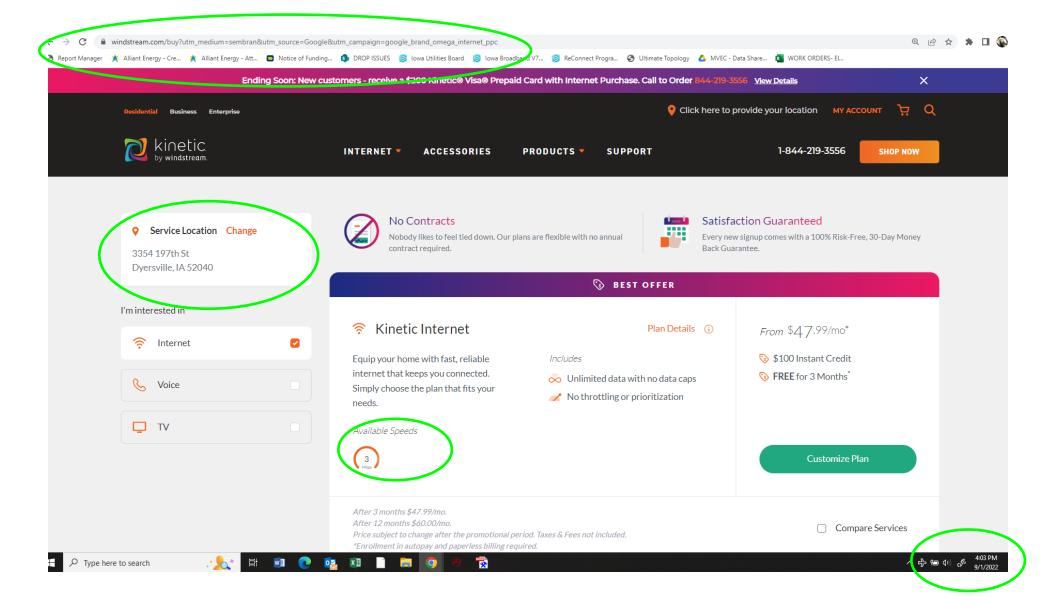
Enter the page number(s) in the cell below identifying the exact location of the proof in the PDF.

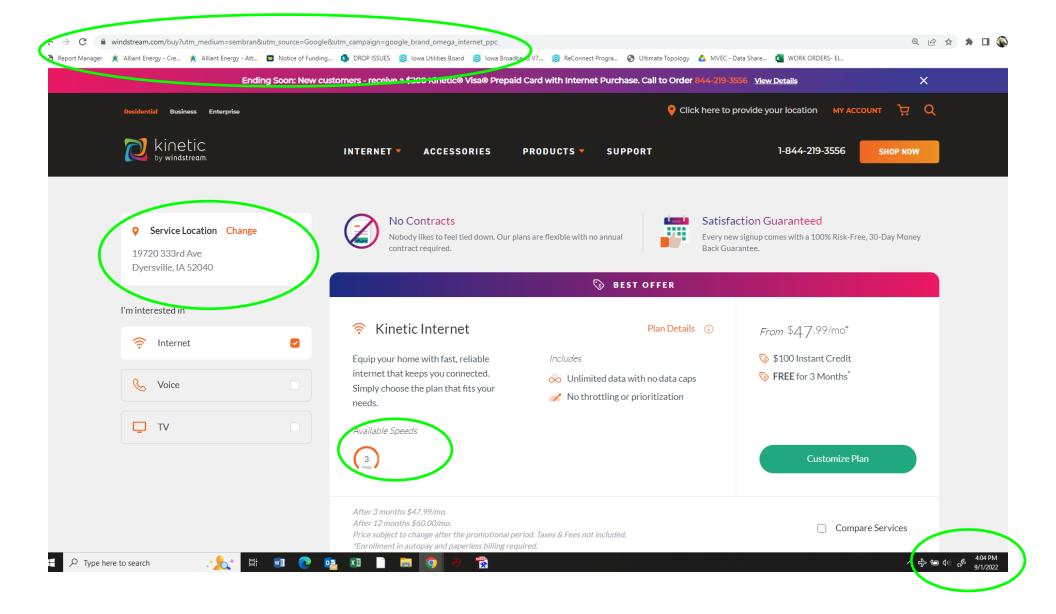
Part												ocation of the pro	, , , , , , , , , , , , , , , , , , ,	
	IA Location ID (if existing)	Street Address	City	State	Zip	Building Type	address (house, multi-residential	Basis	in Mbps for this	for this type of	Sworn Statement/ Survey Response	Broadband study expressly citing location	Speed test at this location	Other
				-	_									
				-	_									
														1
				_										
				-										
				_										
														i
				_										
				-										<u> </u>
				+-	-									
				+										
														-
				-	_									
				<u> </u>										
				_										
		·												
				-	_									<del></del>
				-	_		-							
				-	_									
				+	_									
														í
														-
				-										<del> </del>
				-	_									
				+										
														-
				1										1

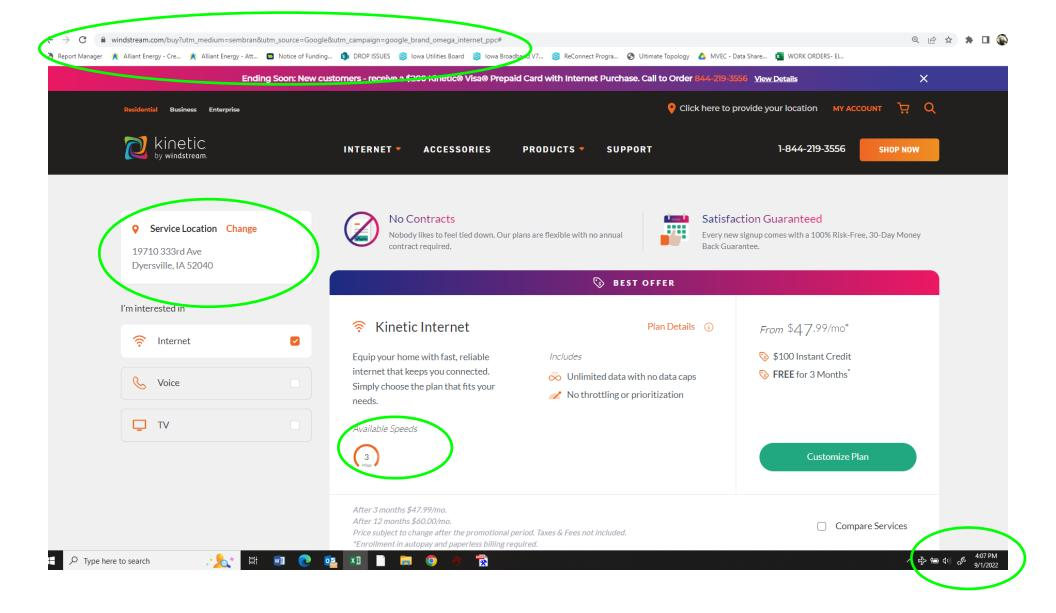


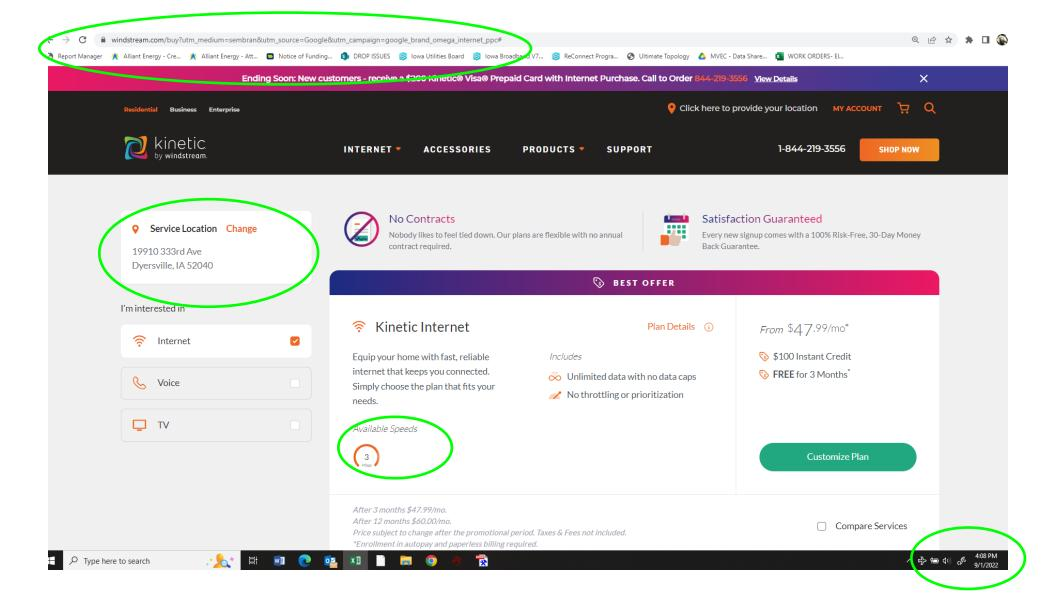


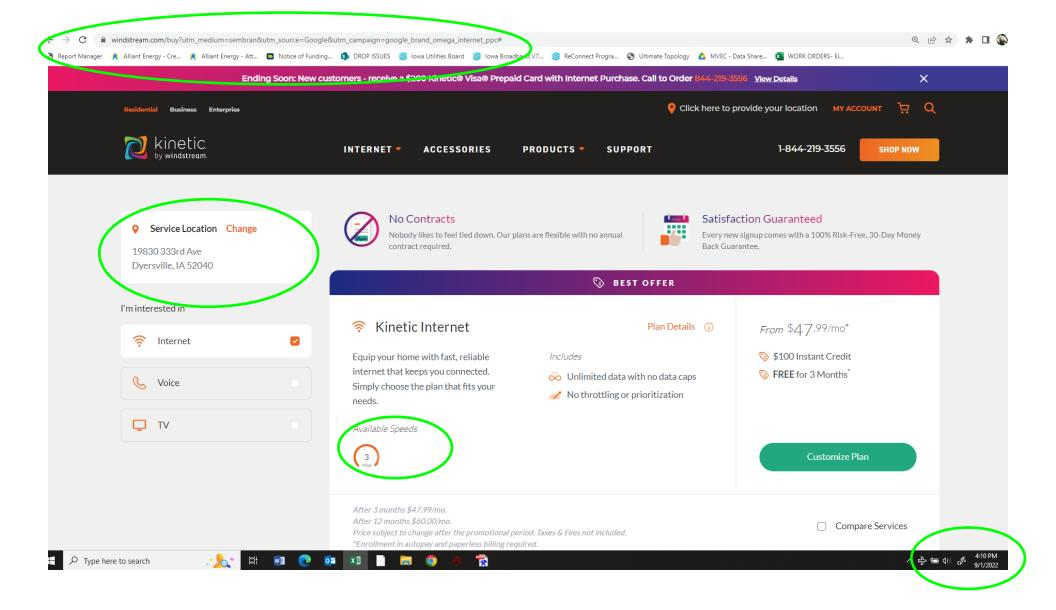












### Scenic Hills Subdivision (Dyersville Iowa ) To OCIO V5 Broadband Map

IA Location ID	Street Address	City	State	ZIP Code	Reported Speed Availble from Windstrem Web Site when I request service	Page #
1096507	33266 XENA ROAD	DYERSVILLE	IA	52040	3 Mbs	1
1140508	33224 XENA ROAD	DYERSVILLE	IA	52040	3 Mbs	2
1299807	19962 333RD AVENUE	DYERSVILLE	IA	52040	3 Mbs	3
20881	3354 197TH STREET	DYERSVILLE	IA	52040	3 Mbs	4
51353	19720 333RD AVENUE	DYERSVILLE	IA	52040	3 Mbs	5
376202	19710 333RD AVENUE	DYERSVILLE	IA	52040	3 Mbs	6
413608	19910 333RD AVENUE	DYERSVILLE	IA	52040	3 Mbs	7
903634	19830 333RD AVENUE	DYERSVILLE	IA	52040	3 Mbs	8